

SIMPLIFY DATA TRANSFER AND AVOID MISTAKES

SMART DATA COLLECTION

SPEED UP FIELD WORK

aiadna Grid

www.ariadnagrid.com



In order to manage efficiently the distribution network it is essential to have a precise and up-to-date knowledge of the topology data of the Low Voltage grid.

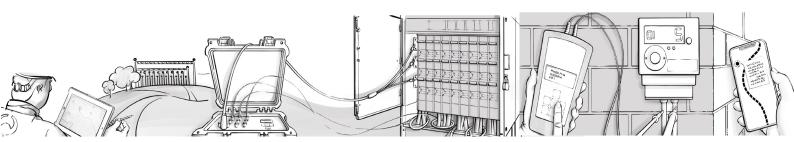
GridGIS Connect app enables field personnel to work with the ILF G2 | ILF G2 Pro, phase and feeder identifiers, and store automatically identification results of electric meter electric connection upstream with Secondary Substation (SS), feeder and phase (electric meter topology).

Suitable for different distribution network arrangements, wether in parallel or cascade mode on wich user can determine the topology data of the consumer with respect to all its distribution elements upstream (Feeder Pillars, or similar) of the LV network, in one only measurement.

Through this application captured data is displayed, on a map view of the work area. After completing work, the results are exportable to the Utility GIS system in a quick and easy way.



ILF G2 | ILF G2 Pro, phase and feeder identifier



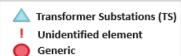
MAIN FEATURES



- Mapping of the different assets/inventory of the distribution network
- Record inventory information of the items in the SS: name, LV panel....
- Record the ILF G2 | ILF G2 Pro device configuration: Central Device Coding, link between feeder number and Rogowski coil connection input number, etc.
- Record Meter ID and picture as well as information corresponding to the rest of elements in the distribution network
- Suitable for different distribution grid arrangements, in cascade mode or in parallel



GPS Position of each reading point: Secondary Substation, Meters, Meter Boxes, etc.





- Meter bar-code scanning
- Add photos of assets

Feeder pillars

Flectric Lighting Boxes



Meters







Log of Line Device detections with time stamp: Central Device - Phase - Feeder result + Date and hour



Work progress tracking



Import/export of GIS system compatible files: GeoJSON, KML, kMZ and Shapefile



Wireless Bluetooth connection

Ask for a demo now!

info@ariadnagrid.com 🍾





GridGIS Map Creator is a digitisation app of electrical networks and underground pipelines.

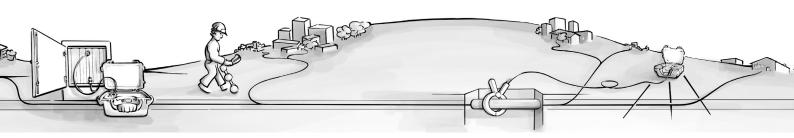
For electrical networks (MV and LV), it allows to map with GPS coordenates the different assets of the grid (aerial or underground): Secondary Substations (SS), feeder paths, manholes, etc, directly on the field.

This app has been specially designed to speed up field work, simplify data transfer to GIS system of utilities and avoid data recording mistakes.

Distribution networks mapping complete solution: MRT-700 + GridGIS Map Creator.



MRT-700 Underground Cable and Pipe Locator



MAIN FEATURES



Record information of Secondary Substation utility assets: SS Name, Transformer, LV Panel, LV Feeders, LV and MV cable types, MV Switchgear, etc.

Register electric network assets: manholes, power boxes, feeder pillars, etc. and pipeline underground elements



Add photos of assets



Draw cable paths and pipeline on map with GPS coordinates



Includes metadata information to each captured point, such as depth, amount of signal (mA), etc.



Wireless Bluetooth connection with the MRT-700 Underground Cable and Pipe Locator of Merytronic



Import/export of GIS system compatible files: GeoJSON, KML, kMZ and Shapefile



Work progress tracking

Ask for a demo now!

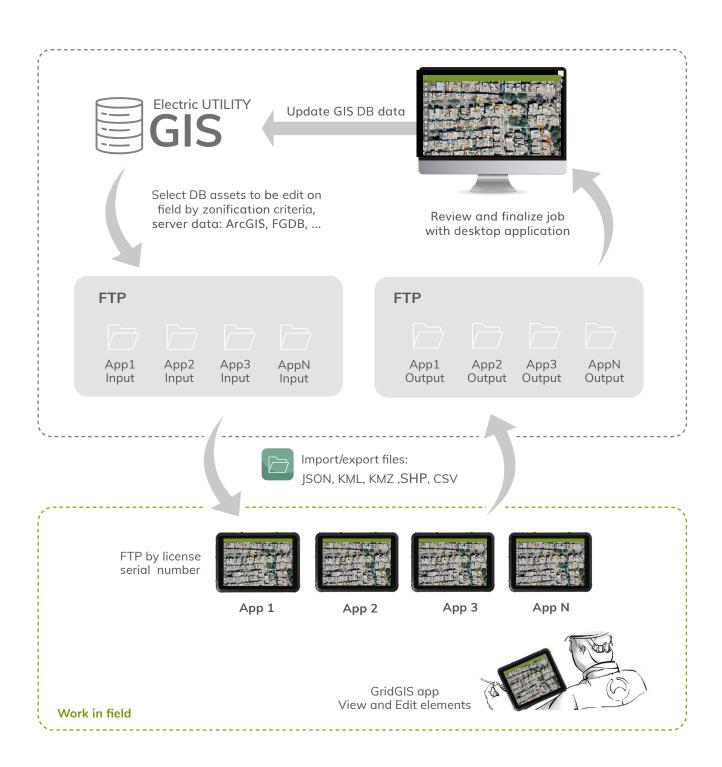
info@ariadnagrid.com 🔭



INTEGRATION DATA with GIS

Data flow scheme between the utility's GIS system and the digitisation apps. The data transfer is done in an automatic way, avoiding errors.

(*) Consult us for other systems and/or architectures.



Ask for a demo now!

info@ariadnagrid.com





+34 946 55 92 70 info@ariadnagrid.com

www.ariadnagrid.com